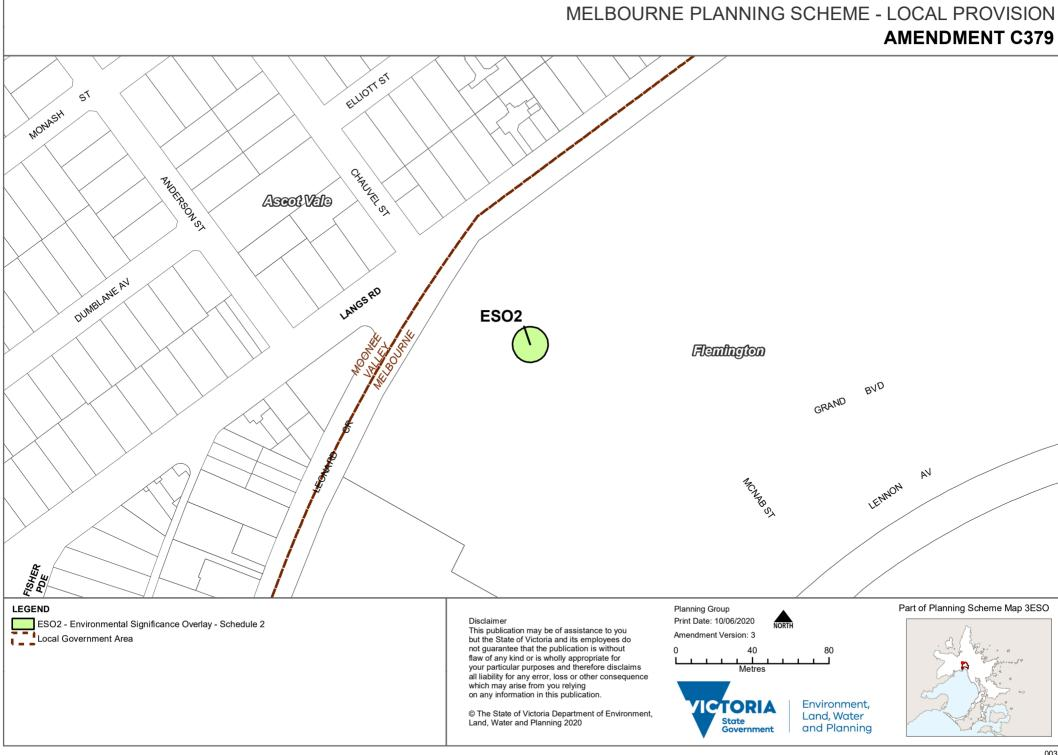
MELBOURNE PLANNING SCHEME - LOCAL PROVISION **AMENDMENT C379** SPENCER ST BOURKEST LITTLE CHURCH ST BOURKE ST KING ST D-ESO2 Melbourne **Dooklands** MCCRACKENS LAME JAMESLANE COLLINS ST LITTLE COLLINS ST FRANCIS ST Part of Planning Scheme Map 8ESO LEGEND Planning Group Disclaimer Print Date: 10/06/2020 D-ESO - Area to be deleted from an Environmental Significance Overlay Local Government Area This publication may be of assistance to you but the State of Victoria and its employees do Amendment Version: 3 not guarantee that the publication is without 100 flaw of any kind or is wholly appropriate for your particular purposes and therefore disclaims all liability for any error, loss or other consequence which may arise from you relying on any information in this publication. **TORIA** Environment, © The State of Victoria Department of Environment, Land, Water State Land, Water and Planning 2020 and Planning Government





MELBOURNE PLANNING SCHEME - LOCAL PROVISION **AMENDMENT C379** BENDALL ENSON ESO2 SMTHFELDRO **Flemingion** HOWLETTST COLOMAL PL WALK SMORCON WESTBOURNE RD SHERWIN ST STOCKMANS VP GATEHOUSE DR RELINDATE BY Kensingion ORICHIONS ARP BY FRANCSLANE MILEST BAYSWATER RO LORN-SEX RANGAL ORE ST ESO2 ESO2 THE CRESCENT NEWNAN LEGEND ESO2 - Environmental Significance Overlay - Schedule 2 Local Government Area Part of Planning Scheme Map 4ESO Disclaimer Planning Group This publication may be of assistance to you but the State of Victoria and its Print Date: 10/06/2020 employees do not guarantee that the publication is without flaw of any kind or is wholly appropriate for your particular purposes and therefore disclaims all liability for any error, loss or other consequence which may arise from Amendment Version: 3 Environment, Land, Water State Government you relying on any information in this publication. and Planning © The State of Victoria Department of Environment, Land, Water and Planning 2020 Metres

MELBOURNE PLANNING SCHEME - LOCAL PROVISION **AMENDMENT C379** SEVENTH AV **ESO2** 4 ROYAL PDE ANGLENASO A 짐 PARK $c_{ENTRE_{AV}}$ PRINCES Carlton North SECOND AV ΑV ESO₂ ESO₂ college Parkville ESO₂ CEMETERY ESO₂ RD EAST PRESCOTTCL SWANSTON ST MORRISON C Carllon LEGEND ESO2 - Environmental Significance Overlay - Schedule 2 Local Government Area Part of Planning Scheme Map 5ESO Disclaimer Planning Group This publication may be of assistance to you but the State of Victoria and its Print Date: 10/06/2020 employees do not guarantee that the publication is without flaw of any kind or is wholly appropriate for your particular purposes and therefore disclaims all liability for any error, loss or other consequence which may arise from Amendment Version: 3 Environment,

you relying on any information in this publication.

© The State of Victoria Department of Environment, Land, Water and Planning 2020

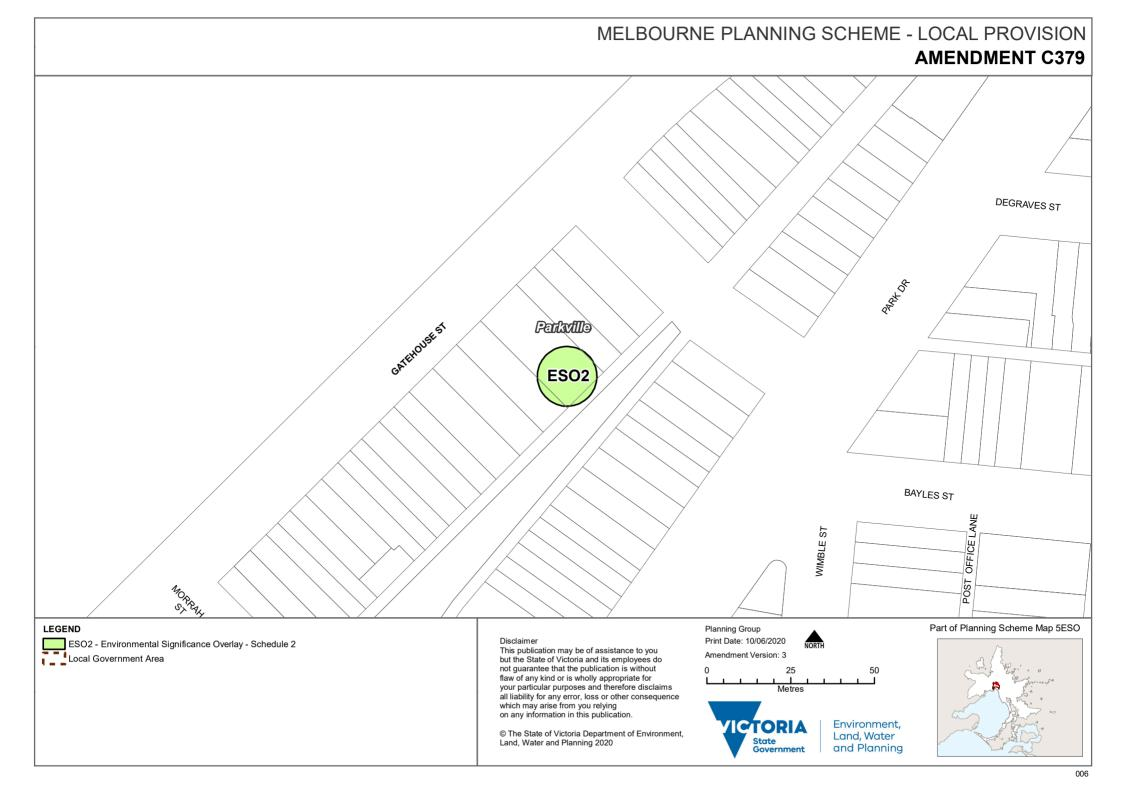
Land, Water

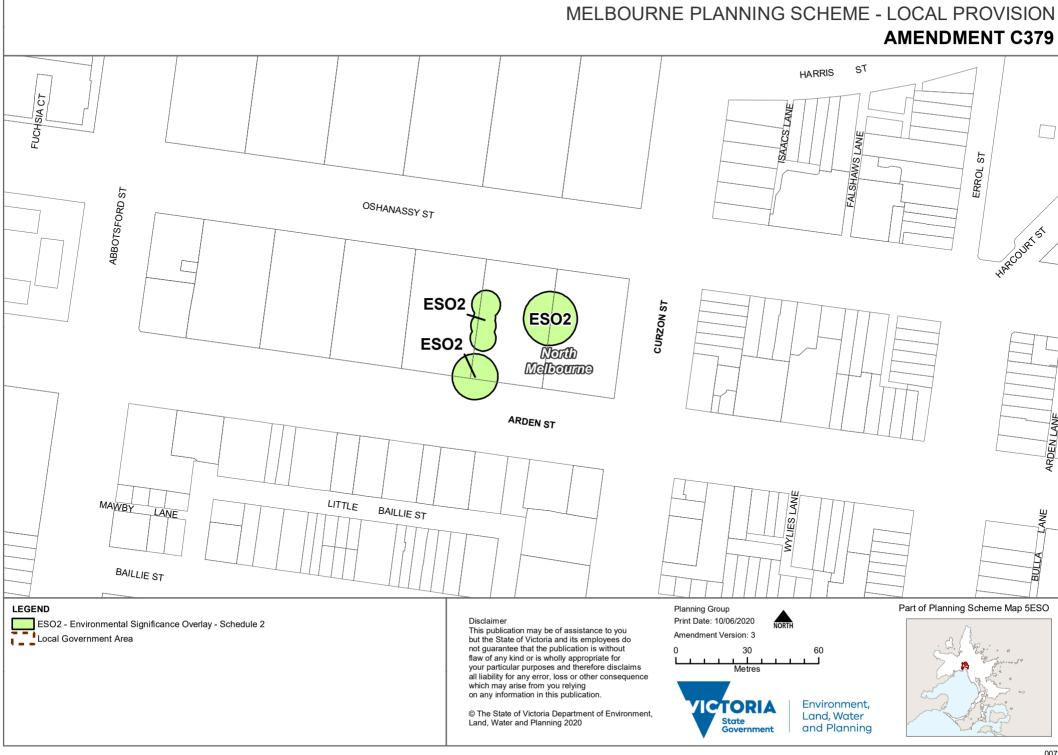
and Planning

State Government

150

Metres

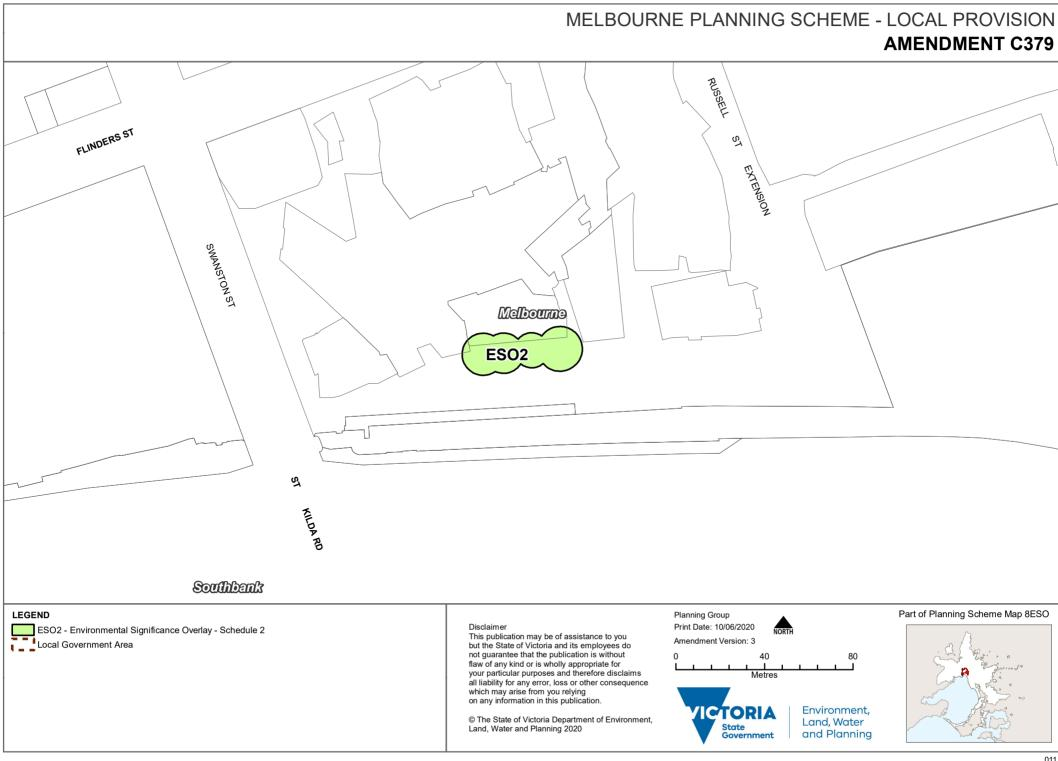


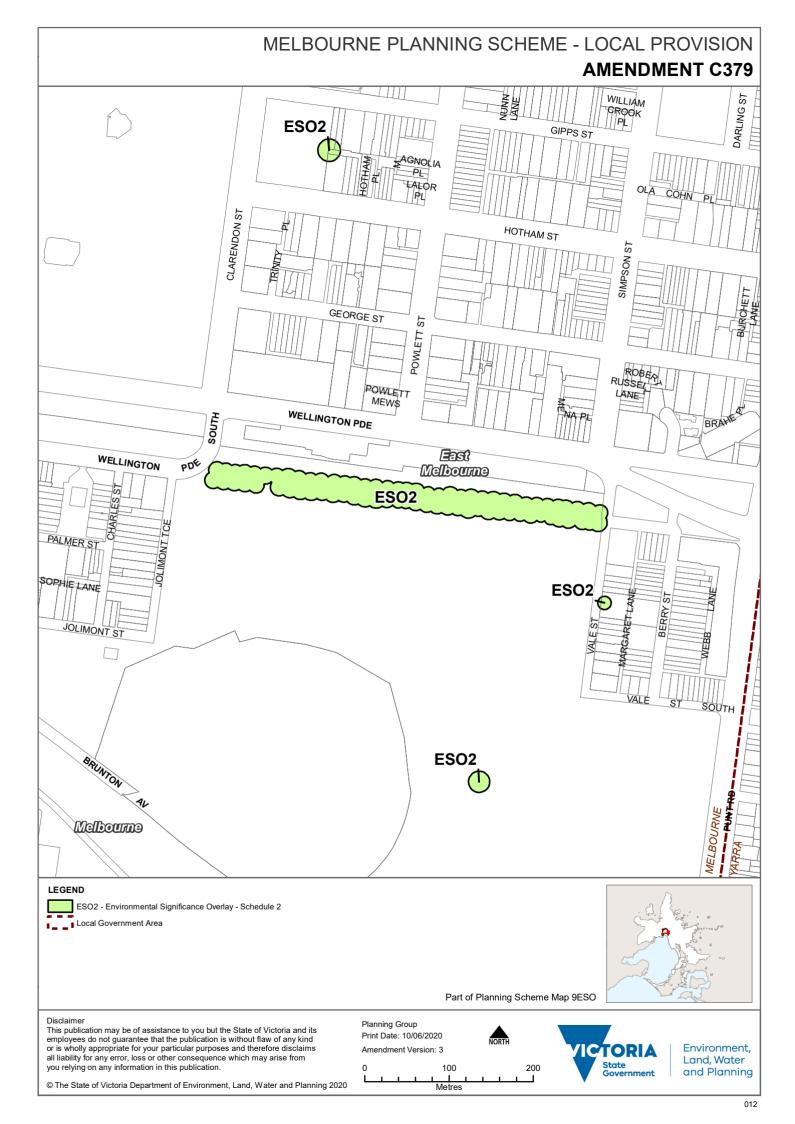


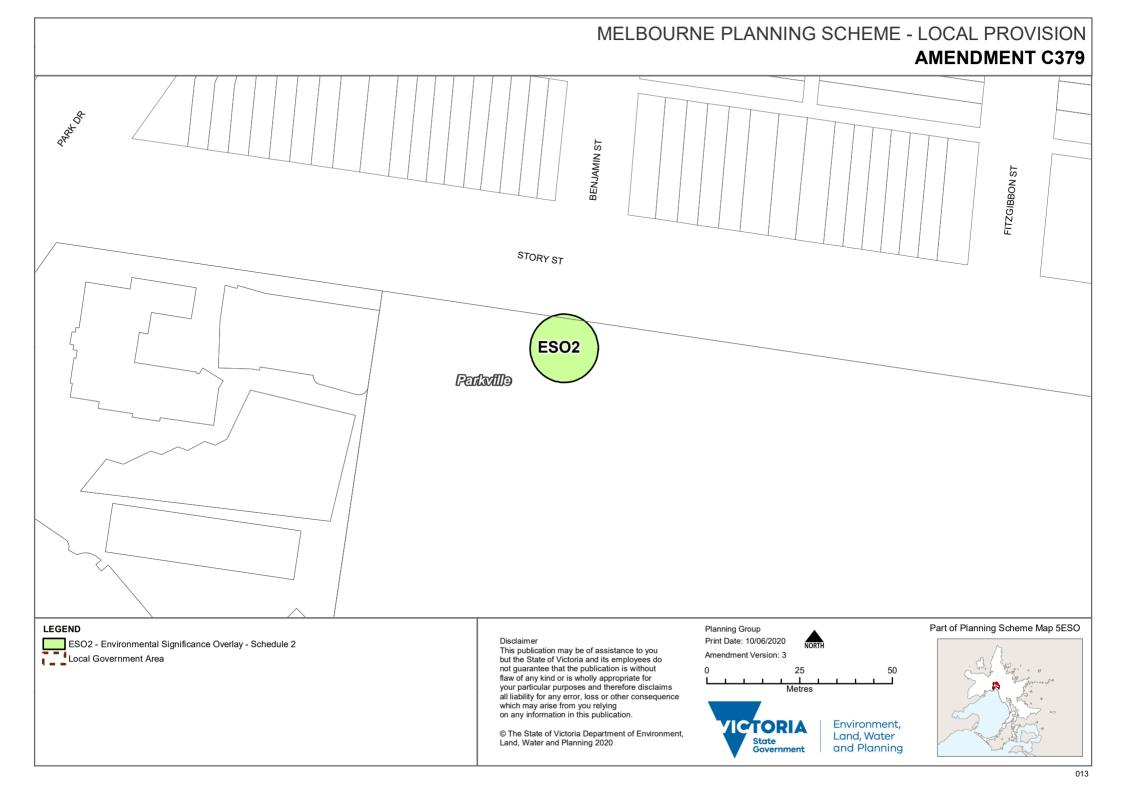
MELBOURNE PLANNING SCHEME - LOCAL PROVISION **AMENDMENT C379** ELGIN ST COCHRANE PL MARKOV PL COURT HOUSE PL LITTLE ELGIN ST PINKYS LANE DRUMMOND ST TYNE ST MACARTHUR RATHDOWNE ST PL NORTH **Carllon** LYGON ST ESO₂ GOLDHAR PL MACARTHUR PL SOUTH WELCH PI CITADEL PL BERNARDI LANE LANE FARADAY ST MOTON PL Part of Planning Scheme Map 5ESO LEGEND Planning Group Disclaimer Print Date: 10/06/2020 ESO2 - Environmental Significance Overlay - Schedule 2 Local Government Area This publication may be of assistance to you but the State of Victoria and its employees do Amendment Version: 3 not guarantee that the publication is without flaw of any kind or is wholly appropriate for your particular purposes and therefore disclaims all liability for any error, loss or other consequence Metres which may arise from you relying on any information in this publication. /ICTORIA Environment, © The State of Victoria Department of Environment, Land, Water State Land, Water and Planning 2020 and Planning Government



MELBOURNE PLANNING SCHEME - LOCAL PROVISION **AMENDMENT C379** MACKENZIE ST GRANTLANE ESO2 BOWEN ST TROBEST Melloume ESO₂ LONSDALEST LITTLE Part of Planning Scheme Map 8ESO LEGEND Planning Group Disclaimer Print Date: 10/06/2020 SSO2 - Environmental Significance Overlay - Schedule 2 Local Government Area This publication may be of assistance to you but the State of Victoria and its employees do Amendment Version: 3 not guarantee that the publication is without flaw of any kind or is wholly appropriate for your particular purposes and therefore disclaims all liability for any error, loss or other consequence which may arise from you relying on any information in this publication. **TORIA** Environment, © The State of Victoria Department of Environment, Land, Water State Land, Water and Planning 2020 and Planning









MELBOURNE PLANNING SCHEME - LOCAL PROVISION

VICTORIA

State

Environment,

and Planning

Land, Water

AMENDMENT C379



publication.

© The State of Victoria Department of Environment,

Land, Water and Planning 2021