## PLANNING PANELS VICTORIA

**Melbourne Planning Scheme Amendment C271** 

**Heritage Overlay HO1205** 

**Subject Site:** 

No. 372 - 378 Little Bourke Street including No. 15 - 17 Niagara Lane

Melbourne

**Expert Heritage Evidence** 

**Prepared for** 

Berjaya Developments Pty Ltd

By

**Robyn Riddett** 

Director

## **Anthemion Consultancies**

POB18183 Collins Street East

Melbourne 8003

Tel. +61 3 9495 6389

Email: rgrd@bigpond.com

July 2018

# No. 372 - 378 Little Bourke Street including No. 15 - 17 Niagara Lane, Melbourne

## 1.0 Introduction

- I have been asked by Doig Architecture, on behalf of Berjaya Developments Pty Ltd, to prepare expert heritage evidence which addresses the heritage aspects of the proposal to include the site in a Heritage Overlay, as a consequence of the *Guildford and Hardware Laneways Heritage Study* prepared by Lovell Chen in May 2017, as a consequence of Melbourne Planning Scheme Amendment C271.
- 2. The Property Schedule included in the *Guildford & Hardware Laneways Precinct Citation* grades the existing building as Contributory.
- 3. The background to the client's objection to the inclusion of No. 372 378 Little Bourke Street in a Heritage Overlay is a development proposal for the site which was well-advanced before any exhibition of Amendment C271 and an assessment of the reasons provided in the *Guildford & Hardware Laneways Precinct Citation* to substantiate significance and inclusion in a Heritage Overlay. In the development proposal No. 372 378 Little Bourke Street is proposed to be demolished whereas the façade of No. 15 17 Niagara Lane is proposed to be retained and new built form constructed behind and which will rise above at a setback. Presently only the façade of this building, i.e. No. 15 17 Niagara Lane, is visible and as no internal controls are proposed, the development proposal will maintain the *status quo*. As such I understand that there is no objection to the inclusion of No. 15 17 Niagara Lane in the Heritage Overlay.
- 4. I have not received any specific instructions other than to prepare expert evidence setting out my opinion. I prepared a draft Heritage Planning Submission to accompany the town planning application to redevelop the site and this evidence includes material contained in that submission where relevant.
- 5. The site is located on the north side of Little Bourke Street and abuts the south-west corner of Niagara Lane. The whole proposed development site comprises No. 372 378 Little Bourke Street and No. 15 17 Niagara Lane.

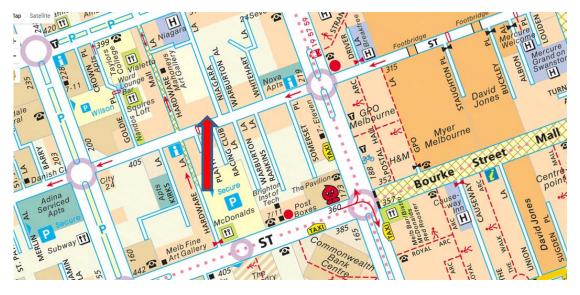


Figure 1 Location map.

Source: Melways.

#### 1.1 Reference Materials

#### 6. I have read:

Planning Panels Victoria. Guide to Expert Evidence.

Planning and Environment Act 1987. Melbourne Planning Scheme. Amendment C271. Explanatory Report.

Melbourne Planning Scheme Incorporated Document Heritage Places Inventory October June 2016.

Melbourne Planning Scheme Incorporated Document Amendment C271: Melbourne Planning Scheme Incorporated Document Guildford and Hardware Laneways Heritage Study 2017: Heritage Inventory.

Melbourne Planning Scheme. Local Planning Policies-Clause 22.04 Heritage Places Within The Capital City Zone. Proposed C258.

Lovell Chen. Guildford and Hardware Laneways Heritage Study: Methodology Report, May 2017.

Lovell Chen. Guildford & Hardware Laneways Precinct Citation. May 2017.

7. I have undertaken an inspection of the site from the street.

## 1.2 Qualifications and Expertise

- 8. I am a director of Anthemion Consultancies and am also an architectural historian, an interior designer and a heritage consultant. I am a graduate architect member of the Royal Australian Institute of Architects, was a Deputy Chair of the Institute's (Victorian Chapter) Heritage Committee and a member of the AIA Awards Jury in the Conservation Section for the years 2000-01. I was at Lovell Chen, architects and heritage consultants for approximately 18 years and most of that time as an associate director. Within that practice and presently my responsibilities include the co-ordination and preparation of conservation management plans, heritage assessments, preparation of expert evidence, development of site interpretation and the restoration of historic interiors.
- 9. I am also a Past President of Australia ICOMOS (International Council on Monuments and Sites), previously the Secretary, of the ICOMOS International Scientific Committee on Risk Preparedness (ICORP) and presently the Treasurer; past Secretary-General of the ICOMOS Scientific Council; inaugural convenor of Blue Shield Australia and past member of the Board, and past Board member of Blue Shield (The Hague) and current Board member (Secretary) of AusHeritage. I am also a member of the Local Government Advisory Committee which is a committee of the Victorian Heritage Council. I have been a heritage adviser in Monash and Bayside and am presently a member of the Yarra Heritage Panel. In the past I have been a long-standing councillor I have provided expert witness statements on similar matters on numerous occasions at Heritage Victoria, VCAT, the Building Appeals Board, independent panels and other similar forums on behalf of councils, objectors and developers. My *Curriculum vitæ* is appended.

## 1.3 Summary of Opinions

- 10. No. 372 378 Little Bourke Street, Melbourne is not covered by any Heritage Overlay at present but is proposed to be included in the Guildford & Hardware Laneways Precinct (HO1205) as a consequence of the Guildford and Hardware Laneways Heritage Study prepared by Lovell Chen in May 2017. The reason why it is proposed to be graded Contributory is: "The principal façade is non-contributory, with the side contributory to Niagara Lane".
- 11. In my opinion the contribution of the east wall of No. 372 378 Little Bourke Street to the precinct and the streetscape of Niagara Lane is minimal in terms of its actual fabric which

has not been cited anywhere as having, of itself, any value whatsoever. Rather significance of this wall is seen as potentially contributing "to the heritage value and character of a laneway".

- 12. If it is the potential contribution which is significant, then in my opinion this can be achieved appropriately by another, i.e. a replacement, wall of similar scale and appropriate design and detailing, as the existing wall.
- 13. In my opinion, to include the whole building of No. 372 378 Little Bourke Street in a Heritage Overlay only because of a perceived contribution of its sideage to the character of Niagara Lane, is unwarranted, in my opinion it could be demolished.

## 2.0 My Response to the Proposed Heritage Overlay

- 14. No. 372 -378 Little Bourke Street and No. 15 17 Niagara Lane, Melbourne **are not** included in any Heritage Overlay at present.
- 15. Amendment C271 proposes to include the Guildford & Hardware Laneways Precinct, which includes the development site, in the Schedule to the Heritage Overlay as HO1205. External paint controls are proposed to apply.
- 16. No. 372 -378 Little Bourke Street and No. 15 17 Niagara lane, Melbourne are not included In the Melbourne Planning Scheme Incorporated Document Heritage Places Inventory October June 2016. However they are included in the Melbourne Planning Scheme Incorporated Document Amendment C271: Melbourne Planning Scheme Incorporated Document Guildford and Hardware Laneways Heritage Study 2017: Heritage Inventory. They are graded Contributory, Viz.:

Little Bourke Street	372-378	Contributory	-
,			
Niagara Lane	15-17	Contributory	-

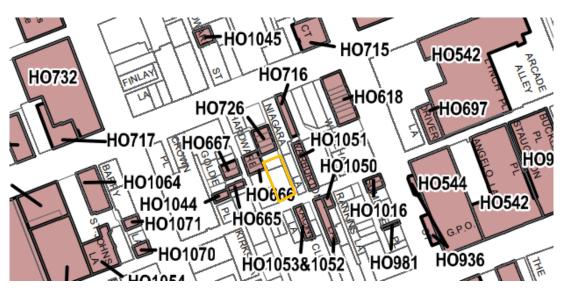


Figure 2 The subject site is shown on the existing HO Map 8.2.

17. Amendment C271 will amend the Schedule to Clause 81.01 Incorporated Documents to introduce two new incorporated documents, *Guildford and Hardware Laneways Heritage Study 2017: Statements of Significance and, Guildford and Hardware Laneways Heritage* 

Study 2017: Heritage Inventory, so that the individual building classification of Significant, Contributory or non-Contributory and the Statements of Significance are considered when making decisions relating to any of the places which are the subject of this Amendment. (https://participate.melbourne.vic.gov.au/amendmentc271)

18. The map accompanying Amendment C271 includes the subject site.

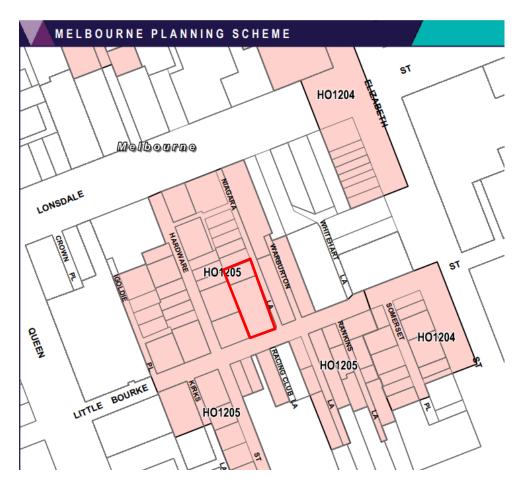


Figure 3 The map accompanying Amendment C271.

19. The entry for No. 372 - 378 Little Bourke Street and Nos. 15 – 17 Niagara Lane in the Guildford and Hardware Laneways Precinct Property Schedule is contained in the *Guildford & Hardware Laneways Heritage Study, Methodology Report* (Block 3, p. 20) prepared by Lovell Chen reads:

370 Little Bourke Street		С	Contributory	Five storey interwar offices, with earlier	-	-	Also contributory to Warburton Alley.
372-378 Little Bourke Street		U	Contributory	Six storey interwar factory to Little Bourke Street, with post-war alterations to principal facade	-	-	The principal façade is non-contributory, with the side contributory to Niagara Lane.
380-384 Little Bourke Street (46 Hardware Lane)		С	Contributory	Two storey Victorian hotel, 1869, with alterations	-	-	Includes single storey north wing which is not contributory. Also contributory to Hardware Lane.
15-17 Niagara Lane	,	С	Contributory	Four storey interwar factory	-	-	om naroware Lane.





Figure 4 The subject site is included in the proposed Guildford and Hardware Laneways Heritage Precinct.

Source: Melbourne Planning Scheme. Explanatory Report Amendment C271.

20. The citation for the Guildford & Hardware Laneways Precinct (HO1205) reads:



#### Statement of Significance

#### What is Significant

The Guildford and Hardware Laneways Precinct is located in the Melbourne Central Business District. The precinct occupies parts of four city blocks bounded by La Trobe Street to the north, Bourke Street to the south, Queen Street to the west and Elizabeth Street to the east. The precinct has a comparatively high proportion of buildings of heritage value, and significant and contributory buildings in the precinct date from the 1850s through to the interwar period. While precinct development is diverse, many of the graded buildings are former factories and warehouses, with some more modest workshops, of the late nineteenth and early twentieth centuries. The precinct boundary is not contiguous, and in some cases the laneways stop at little streets or main streets and thoroughfares, before recommencing on the other side. The side and rear elevations of buildings of significant and contributory heritage value, can also be important precinct contributors. Where there is historic development to both sides of a laneway or street, including the fronts, sides or rears of properties, the precinct boundary generally incorporates the subject laneway or street. Laneways also provide a setting to the properties, again including property sides or rears. Lanes within the precinct also retain, to a greater or lesser degree, original bluestone kerbs, channels and flagstones.

## How is it Significant

The Guildford and Hardware Laneways Precinct is of historical, social and aesthetic/architectural significance to the City of Melbourne.

#### Why is it Significant

The Guildford and Hardware Laneways Precinct is of historical significance. The laneway network within the precinct provides evidence of the evolution and growth of the central city within the structure of the large city blocks and rigid

geometry of the 1837 Hoddle Grid. While the grid plan included main streets, and east-west running little streets, the lanes proliferated off this framework, generally in a north-south direction, as the city evolved and developed. The precinct and its laneways and little streets also demonstrate changing historical land uses, and retain building types which reflect these uses and evolving patterns of occupation and development in central Melbourne. The number and extent of lanes in the precinct is reflective of their significant growth in the CBD from the mid-nineteenth to the mid-twentieth century, with 235 named lanes in the broader city by 1935. The precinct's lanes historically serviced the rears of properties fronting other streets, and acted as thoroughfares through large city blocks. Their typical north-south alignment is reflective of the boundaries of the late 1830s and 1840s large Crown allotments. With increasing subdivision, density and changing land use patterns, many early lanes also evolved into distinct streets with their own character and property frontages. The changing names of some lanes attests to their evolving histories and land uses. Throughout much of the second half of the nineteenth century, small scale residential development and commercial activity was the overriding precinct land use. The former included modest cottages and dwellings, sometimes of substandard construction; while the latter included Melbourne's famous horse bazaars, numerous hotels and small scale workshops. From the late nineteenth century and into the early twentieth century, many earlier small buildings were demolished and replaced by larger factories and warehouses. The precinct's location, away from the main commercial areas to the south and east, also enabled this next phase of development, due to the relatively cheaper land values. Diverse businesses occupied the buildings, and included printers, publishers and stationers, bulk stores, manufacturing businesses, and light industry. Many of these buildings remain in the precinct. In the later twentieth century, a new wave of residents and businesses were attracted back to the precinct, as part of the City of Melbourne's revitalisation of the central city laneways. (Criterion A)

The Guildford and Hardware Laneways Precinct is of social significance. This largely derives from the popularity of the revitalised and vibrant laneways of the precinct, with residents and visitors attracted by the activated laneway streetscapes, street art, and numerous bars, cafes, night clubs, galleries and boutique retail outlets. The laneways are also valued by the community as unique public spaces within the CBD. (Criterion G)

The Guildford and Hardware Laneways Precinct is of aesthetic/architectural significance. The laneways in particular form distinctive streetscapes within the central city, their significant heritage character enhanced by the diverse collection of historic buildings, including former factories and warehouses, with some workshops, and their rich materiality. Face red brick is the dominant material, complemented by bluestone, rendered masonry and concrete. The heritage character also derives from the narrow footprint and dimensions of the lanes, given emphasis by the bordering buildings with tall and/or long facades and walls, with no setbacks. Some warehouses have elevated ground floors, and visible subbasements, which while being illustrative of original loading arrangements, also contribute to the distinctive aesthetic of some lanes. Lanes within the precinct retain to a greater or lesser degree original bluestone kerbs, channels and flagstones, which also contribute to the materiality and heritage character of the precinct. (Criterion E)

The precinct is additionally important for demonstrating the principal characteristics of the laneway network of the broader city. The alignment and layout of the precinct's lanes reflects their origin within the formal Hoddle Grid, their proliferation within the original large city blocks, and their historic servicing

and right-of-way roles. Importantly, the laneways of the precinct also largely retain their original arrangement, as evident in nineteenth century sources. (Criterion D)

#### Key characteristics

The following are the key characteristics of the precinct, which support the assessed significance:

- Laneways predominantly follow a north-south alignment, reflective of the boundaries of the large Hoddle Grid (Crown land) allotments of the late 1830s and 1840s.
- Density of laneways is reflective of their proliferation within the large city blocks from the mid-nineteenth century, following increased subdivision and changing land use patterns.
- Laneways include those which are distinct streets with property frontages; and those which have formed to the sides or rears of properties.
- Narrow proportions, emphasised by walls of buildings, provide a unique character to the laneways as public spaces.
- Contributory components of buildings to the precinct include side and rear elevations, as well as property frontages and facades. [Emphasis added.]
- Contributory building materials include face red brick, bluestone, rendered masonry and concrete. Of note is the limited overpainting of original external walls. [Emphasis added.]
- Windows and doors expressed as punched openings in masonry walls rather than large expanses of glazing.
- Original window and (to a lesser degree) door joinery, including nineteenth century timber elements, and more commonly steel windows from the interwar period.
- Buildings are typically constructed from boundary to boundary, with no setbacks.
- Heights of buildings vary but are generally within the one to four storey range, with some exceeding this.
- Other notable built form characteristics include elevated ground floors and visible basements; high parapets and very little visibility of roof forms; original signage and building names; chamfered corners; hoists and crane beams to warehouses, providing access to upper levels; and timber and concrete buffers.
- There is a general absence of vehicle parking arrangements.
- Contributory laneway materials include bluestone kerbs, channels and flagstones.
- 21. The salient points in the Statement of Significance which are germane to this matter are underlined above. None of the other physical attributes or characteristics are affected i.e. contributed to or detracted from, in any way by the existing building.




Figure 5 Aerial view of the subject site and environs.




Figure 6 The east wall of No. 372 – 378 Little
Bourke Street, Melbourne is on the left of
the photograph.

22. The existing Little Bourke Street building is a nondescript 6 storey concrete building. It is described in the Lovell Chen 'Guildford and Hardware Laneways Precinct Property Schedule' as "Six storey interwar factory to Little Bourke Street, with post-war alterations to principal façade". Presently it is not graded, it is not included in the *Heritage Places Inventory June 2016*, it is not included in a Heritage Overlay but it is proposed to be included in HO 1205, the Guildford & Hardware Laneways Precinct. The building is proposed to be graded 'Contributory'. However, the reason why No. 372 – 378 Little Bourke Street is proposed to be graded Contributory is: "The principal façade is non-contributory, with the side contributory to Niagara Lane". No further elucidation has been found to clarify exactly what its contribution to Niagara Lane might be other than for

Niagara Lane is notable for its narrow width and the height and sheer walls of its built form. These factors combine to produce a heavily-overshadowed, canyon-like environment. Key buildings include a group of four, three-storey warehouses at nos 25-31 built in 1887 to designs by architect George De Lacy Evans. These are reasonably similar to other boom era warehouses in the precinct but are executed with architectural distinction. ... Other buildings are typically of interwar origin but nonetheless, reinforce the scale and red brick character the lane. <sup>1</sup>

- 23. No. 372 378 Little Bourke Street is at some distance from the De Lacy Evans warehouses and between them and No. 372 378 Little Bourke Street is No. 15 17 Niagara Lane. There is no direct connection and therefore no contributory or supporting element in the Niagara Lane Streetscape as a consequence of the proximity of the subject site and the De lacy Evans site.
- 24. Under section 3.5.8 of the report it states
  - 3.5.8 Sides and rears of properties

The property schedules attached to the precinct citations indicate where the rear or side of a property contributes to the historic character and significance of the precinct. This reflects the particular situation in these precincts, where the rear or side of a property can contribute to the heritage value and character of a laneway or little street. It can also occur where the front of a property has been changed or replaced, and has lost its heritage character and value, but the historic rear or side property component to the laneway is retained. In some cases these rear or side components or elevations have their own entrances, and historically have accommodated a different use or operation to the front or main building component.

25. The wall to the south end of the west side of Niagara Lane is render with a shop display window in the corner and which does not appear to be original. There is no entrance to the building from Niagara lane. Opposite on the east side of Niagara Lane is a brick wall. Further north on the west side is a brick wall. If the contribution to Niagara Lane is to retain a strong street wall to maintain the character of the lane then a new wall, or building sideage, of appropriate style and similar proportions to the existing wall will make a similar or the same contribution as does the existing street wall. In my opinion, to propose a Heritage Overlay over the whole of No. 327 – 378 Little Bourke Street just to maintain a sense of a street wall to Niagara Lane is unwarranted.

<sup>1</sup> Lovell Chen. Guildford and Hardware Laneways Precinct: Precinct Citation. p. 24.

<sup>2</sup> Lovell Chen. Guildford and Hardware Laneways Heritage Study Methodology Report. p. 10.

26. Further, as the matter stands at present, according to the *Guildford and Hardware Laneways Precinct Property Schedule* the façade and everything other than for the east wall is not considered to have any significance and therefore could be demolished. Should this approach be taken then the difficulty in, and indeed the wisdom of, retaining the east wall and the constraint that it would pose on any design for an infill building would be considerable and probably more than intended by the Schedule.

#### 3.0 Conclusions

- 27. In my opinion the contribution of the east wall of No. 372 378 Little Bourke Street to the precinct and the streetscape of Niagara Lane is minimal in terms of its actual fabric which has not been cited anywhere in the Guildford & Hardware Laneways Precinct Citation as having any value of itself whatsoever. Rather significance of this wall is seen as potentially contributing "to the heritage value and character of a laneway".
- 28. If it is the potential contribution which is significant, then in my opinion this can be achieved appropriately by another, i.e. a replacement, wall of similar scale and appropriate design and detailing, as the existing wall.
- 29. In my opinion, to include the whole building of No. 372 378 Little Bourke Street in a Heritage Overlay only because of a perceived contribution of its sideage to the character of Niagara Lane, is unwarranted, moreover since the building itself has been found to not have any heritage significance and therefore could be demolished

#### 4.0 Declaration

30. I have made all the inquiries that I believe are desirable and appropriate and no matters of significance which I regard as relevant have to my knowledge been withheld from the Panel.

## APPENDIX A Curriculum vitae

Curriculum Vitæ

Robyn Riddett

#### **ROBYN RIDDETT**

#### QUALIFICATIONS:

BA (Hons.), (Melb); Grad. Dip. (Int. Des.) (Distinction) (RMIT); M. Arch. (RMIT), M. Proj. Man. (in progress RMIT), ALAA, M. ICOMOS.

#### EXPERIENCE:

Lovell Chen (formerly Allom Lovell & Associates) Architects and Heritage

Consultants - 1988- to May 2007 (Associate Director)

University of Melbourne, Department of Architecture and Building: Tutor in History of European Architecture for Prof. Miles Lewis - 1990. Sessional lecturer Deakin University in Risk Preparedness and Cultural

Heritage - 2002-

#### **CURRENT POSITION:**

Director, Anthemion Consultancies (Heritage, Conservation, History, Museums)

#### RESPONSIBILITIES:

Project Co-ordination and Management

Development of Conservation and Management Policy

Heritage Assessments

Advocacy

Restoration, Investigation and Design of Decorative Finishes and Interiors

Client Liaison

Heritage Panel - City of Yarra

#### MAJOR PROJECTS INVOLVEMENT (AT LOVELL CHEN)

## CONSERVATION ANALYSES AND CONSERVATION MANAGEMENT PLANNING, HERITAGE ASSESSMENTS, URBAN CONSERVATION

Flemington Racecourse Hotel Windsor, Melbourne (Updated

2007)

Janet Clark Hall, University of Canberra: Nomination to the

Melbourne National Heritage List

Myer, Melbourne St Aidan's Orphanage, Bendigo Inner Circle Railway Linear Park Government House, Yarralumla

(Update 2007)

Richmond Park and Caretaker's Herald & Weekly Times Building

Cottage, Richmond

Victorian College of the Arts

Richmond Maltings & Nylex Sign Grainger Museum, (Melb. University) Burnley Horticultural Campus,

(Melb. University)

Umina, Lansell Rd, Toorak Essendon Airport

Hepburn Springs Lincoln Mills, Coburg The Rialto Dookie Agricultural Campus

Eta Factory, Braybrook Genazzano and Grange Hill, Kew Melbourne Customs House Melbourne GPO (Updated 2006)

Lowther Hall, Essendon Denton's Hat Mill

Rosaville (Melb. University) Benvenuta (Melb. University)

St Kilda Library Black Rock House

Edinburgh Gardens, Fitzroy Kinnears, Footscray

Mercy Hospital Bendigo Abbatoirs St Mary of the Angels, Geelong Jolimont Square, East Melbourne

Rivoli Theatre, Camberwell Stamford Park, Rowville Scots Church Car Park

Veterinary Precinct, University of

Melbourne

Preston Tram Workshops

Royal Australasian College of Surgeons

Bee Hive Building, Bendigo

Sale Swing Bridge

Fitzroy Gardens, Melbourne 420 Spencer St, Melbourne Werribee Railway Station

Little Sisters of the Poor Home for the

Aged, Northcote Carlton Gardens Adelaide Gaol

Lyndhurst Hall, Pascoe Vale Rupertswood, Sunbury 3 Treasury Place, Melbourne Beechworth Heritage Precinct

St Kilda Synagogue Assembly Hall, Melbourne Mayfield, Moorabbin

Henderson Fountain, North Melbourne Clunes Uniting Church and Manse Gill Memorial Home, Melbourne Royal Exhibition Building, Melbourne

Lyceum Club, Melbourne
Bishopscourt, East Melbourne
Split Point Lighthouse, Airey's Inlet
Ballarat Tram Feasibility Study

Alma Park, St Kilda

Parliament House, Melbourne Victory Park, Castlemaine

Fitzroy, Collingwood and Richmond Town Halls Contents Survey

Historic Water Features in South-West Victoria

victoria

Perth Town Hall

Pre-1851 Buildings in Victoria Survey

Victoria Street Drill Hall, Melbourne St Kilda Botanic Gardens Sidney Myer Music Bowl Ballarat Town Hall

Central Government Precinct, Perth Jacksons Hill (Caloola), Sunbury

Ardoch Village, St Kilda

Convent of the Good Shepherd, South Melbourne

Ballarat Brewery

Grace Park House, Hawthorn Emily MacPherson College

Vaughan Springs

Royal Victorian Institute for the

Blind

Mutual Stores and Empire Building

Lowther Hall, Essendon Mount Buffalo Chalet Ballarat Railway Station The Domain, Melbourne St Francis Church, Melbourne St Johns Church, Toorak Anselm, Caulfield

Bendigo Mining Exchange Princes Bridge, Melbourne

**Richmond Maltings** 

Alexandra Fountain, Bendigo

Cranlana, Toorak Sandridge Rail Bridge East Melbourne Synagogue Charter House, Melbourne Lithgow Small Arms Factory

Alfred Hospital

Bendigo Ordnance Factory Melbourne Telephone Exchange

Albury Training Depot
Holy Trinity, Williamstown
Heidelberg Repatriation Hospital
Bontharambo, Wangaratta
Powlett Street Drill Hall

Villa Alba, Kew Coolart, Somers Aradale, Ararat

Lake Wartook Reservoir

Fitzroy Town Hall

Pentridge Prison, Coburg Former Tramways Building,

Melbourne

St Marys Monastery, Ballarat Charsfield, Melbourne

Victorian Arts Centre
City of Melbourne Building S

City of Melbourne Building Society Building

Williamstown Rifle Range Pavilion Rubicon Hydro Electric Scheme,

Victoria

Mayday Hills Lunatic Asylum,

Beechworth Willsmere, Kew

Convent of the Good Shepherd, Abbotsford

National Gallery of Victoria Mosspennock, East Melbourne 1881 Building, Melbourne University

WWII Sites and Events in East

Gippsland

Explosives Factory, Maribyrnong

Victorian Railways Administration

Building, Melbourne

Royal Society, Melbourne Stonnington - Buildings and Garden

Studies

Storey Hall (RMIT), Melbourne Victoria Barracks, Melbourne

RAAF Williams (Point Cook and

Laverton)

Australian Defence Industries: Ammunition Factory at Footscray, Ordnance Factory at Maribyrnong, Ammunition and Bomb Filling Factory,

St Marys' NSW.

Chateau Yering, Yering Holeproof Factory, Deepdene Government House, Canberra Hawthorn and Malvern Tram Depots

Port Phillip Bay Fortifications 380 Collins Street Melbourne (Gothic Bank, Former Stock Exchange and

Former Safe Deposit Building)

Cameron House, Armadale

Royal Arcade, Melbourne Wattle Park, Burwood

Glenara, Bulla

Colonial Sugar Refinery, Yarraville

Old Observatory Site and Director's Residence, Royal Botanic Gardens,

Melbourne

Windsor Hotel , Melbourne Laurel Lodge, Dandenong Collingwood Town Hall

Army Drill Halls Study (Victoria) Regent Theatre (Melbourne) Princess Theatre (Melbourne)

## URBAN CONSERVATION, DESIGN AND PLANNING

Municipal Heritage Reviews:

Bayside, Yarra, Moreland, Banyule, Darebin, Port Melbourne, Fitzroy, Whitehorse, Melbourne, Swan Hill, Bass Coast Shire, Greater Shepparton

Heritage Advisor: Monash, Bayside (with Lovell Chen)

Wilsons Promontory National Park

Urban Land Authority Estates Design Guidelines

Fitzroy Heritage Development Guidelines

Ballarat Urban Design Framework

Glenrowan Masterplan

Port Albert Masterplan

High Street, Echuca

Footscray Park and Maribyrnong Aquatic Centre

Maribyrnong Open Space Study

City of Moreland Advisory Panel (Heritage)

Review of Local Government Guidelines, Victoria

Ballarat Hospital and Railway Precincts

#### **EXPERT WITNESS AND HEARINGS**

(Heritage Victoria, Australian Heritage Commission, VCAT, Panel Hearings, Building Appeals Board)

285 Punt Road, Richmond 237-243 New St, Brighton

11-19 Bank Place, Melbourne
4 James St, Richmond
424 Bridge Rd, Richmond
72 Orr St, Shepparton
40 Glenard Drv, Eaglemont
245 Scotchmer St, North Fitzroy
717 Toorak Rd, Toorak
284 Smith St, Collingwood
152 Park Drive, Parkville
185-189 Hotham St, East Melbourne
Stockade Ave, Coburg (Pentridge)

Kal Kallo Park, Kal Kallo St Anne's Church, Westmeadows

Kinnears, Ballarat Rd, Footscray

284 Smith St, Collingwood
152 Park Drv, Parkville
Woodlands Hotel 84-92 Sydney Rd,
Coburg
47 Richmond Terrace, Richmond
137-9 Palmerston St, Carlton
109-111 Addison St, Elwood
4-6 Ferguson St, Williamstown
71-75 Leicester St, Fitzroy
Armytage Stables, Geelong
257 Station St, Carlton
15 Mona Place, South Yarra
308 Albert St, East Melbourne
Bendigo Abattoirs
St Kilda Synagogue

Royal Hotel, Clifton Hill Royal Botanic Gardens 146 Nott St, Port Melbourne 342 Napier St, Fitzroy Little Sisters of the Poor Home for the Aged, Northcote Tolarnos Hotel, St Kilda Fox Hay, Port Melbourne George/Gore St , Fitzroy 382 Barkly St. Elwood Convent, Beaconsfield Pde, Sth Melb Larundel, Plenty Road, Bundoora The Edward Wilson Trust Cottage, 320 Elgar Road, Box Hill Pran Central, 325 Chapel St, Prahran 32 Grosvenor St, Brighton

624-8 Queensberry St, North Melbourne 398 Glenferrie Rd, Kooyong 287 Station St, North Carlton 61 Lygon St, Brunswick Preston Tram Depot, Preston 380 Russell St, Melbounre 72 Westgarth St, Fitzroy 864 Swanston St, Carlton 21 Salisbury St, Balwyn 28-32 Pinoak Cres, Newmarket 375 Canning St, Carlton South Community Stables, Flemington Racecourse Westmeadows Tavern, Westmeadows Bayside Panel Hearing Amendment C37-38 3-5 Day St, Daylesford 1452 Dandenong Rd, Oakleigh 36 Moore St, Footscray Moutafis Statue, Warrawee Park, Oakleigh 681 Orrong Rd, Toorak 38 Park St, South Yarra Bradmill Site, Footscray Wingrove Cottage, Eltham 715 Toorak Rd, Toorak 15 Alta Street, Canterbury St Vincents Hospital (Druids Bld) Glen Park, Selby 609 Lygon St, Carlton 26 Queens Parade, North Fitzroy Melbourne Omnibus Stables and Gas Regulator Buildings Victorian Arts Centre 70 Queens Rd, Melbourne 30 Claude St, Northcote 14 Uvadale Grove, Kew 42 David St, Brunswick

White Swan Hotel, Swan Hill
Samdy Site, Port Melbourne
Waverley Park
11 Stevedore St, Williamstown
33 Howe Cresc. Sth Melbourne
6 Stirling Street, Kew
33 Docker Street, Richmond
32 Lesney Street, Richmond
10 Power Avenue, Toorak

40 Normanby St, Brighton Bishopscourt, East Melbourne 744 Canterbury Rd, Surrey Hills 10 Carlisle St, St Kilda Bayside Panel (L15) Berwick Primary School 20A&B Logan Street, Canterbury East Doncaster Primary School 456-460 Mitcham Road, Mitcham 94 Hodgkinson Street, Clifton Hill (House of the Gentle Bunyip) 2 Lyell Street, South Melbourne 226 Napier Street, Fitzroy 2 Monkstadt St, East St Kilda Caloola (Jacksons Hill), Sunbury Old Observatory Site, Melbourne Victoria Brewery, East Melbourne

Sunshine-Harvester Massey-Ferguson Site, Sunshine Bell Street State School, Fitzroy Yorkshire Brewery, Collingwood Government House, Canberra Holeproof Factory, Deepdene Collingwood Town Hall Darebin Conservation Study (Northland, Howe Leather and former Salvation Army Barracks) Hawthorn and Malvern Tram Depots 80-110 Trenerry Cres, Abbotsford 9 Dunn St, Richmond 1 Hannaslea St. Box Hill 102-128 Bay St, Port Melbourne 28 Grosvenor St, Brighton Harkaway Primary School 23 Foster Street, St Kilda The Mansion, 83 Queens Road 9 Green Street, Richmond 1 Sussex Street, Pascoe Vale (McDonalds) 62 The Esplanade, Brighton 36 Napier Street, Fitzroy Williamstown Rifle Range Pavilion Rubicon Hydro -Electric Scheme Victorian Arts Centre Mayday Hills Lunatic Asylum, Beechworth Ardoch Village, St Kilda

Royal Arcade, Melbourne Wattle Park, Burwood Storey Hall (RMIT) Laurel Lodge, Dandenong ADI Footscray and Maribyrnong Copelen Street Babies Home, South Yarra

Australian Defence Industries: Ammunition Factory at Footscray, Ordnance Factory at Maribyrnong,

#### SITE INTERPRETATION

Melbourne GPO
Kelly Siege Site, Glenrowan
Victoria Brewery Museum
H V McKay Sunshine-Harvester Site,
Sunshine
Dight's Mill, Collingwood
Jones Bond Store, South Melbourne

Kinnears, Footscray
Docklands
Willsmere, Kew
Yarraville Railway Station
Interlocking Gates - Video
Windsor Hotel
Australian Defence Industries:
Former Ammunition Factory at
Footscray, Ordnance Factory at
Maribyrnong - Video

## INVESTIGATION, ANALYSIS AND RESTORATION OF DECORATIVE FINISHES AND INTERIOR SCHEMES

Royal Australasian College of Surgeons Former Tramways Building, Melbourne Storey Hall (RMIT), Melbourne Royal Exhibition Building, Melbourne Melbourne University Graduate School ANZ Gothic Bank, Former Stock Exchange and Safe Deposit Building Lirrewa House, Caulfield

Princes Bridge, Melbourne Court of Appeal, Melbourne Richmond Town Hall Ardoch Village, St Kilda Melbourne Town Hall State Library of Victoria (Queen's, Palmer and Monash Halls) Wardlow, Parkville Pearce House, Hawthorn Royal Arcade, Melbourne Collingwood Town Hall Laurel Lodge, Dandenong Princess Theatre, Melbourne

#### INTERIOR DESIGN AND BUILDING REFURBISHMENT PROJECTS

Myer Mural Hall, Melbourne Royal Australasian College of

Surgeons

St Kilda Library Melbourne City Synagogue
Cullymont, Canterbury State Library LaTrobe Reading

Room

Flinders Street Station Royal Mint, Melbourne
Talma Building,, Melbourne
Clarke House, Hawthorn Government House, Perth
Sidwell House, Hawthorn Parkin House, Fitzroy
Melbourne Cricket Club Former Tramways Building,

Melbourne

Stonnington, Malvern
Melbourne Town Hall Public Areas
Admiralty House, Kirribilli
Dennerstein House, Fitzroy
Kostka Hall (Xavier College), Brighton
The Australian Club, Melbourne

(President's Room)
Laurel Lodge, Dandenong

Regent Theatre, Melbourne Government House, Canberra RAAF Williams Officers' Mess Lirrewa House, Caulfield Athenaeum Theatre, Melbourne Princess Theatre, Melbourne

#### Professional Affiliations, Memberships etc.

Australia ICOMOS. President 1996-97

Australia ICOMOS. Executive Committee, 1993-98

Australia ICOMOS. Member

Australian Heritage Commission. Reference Group on National Heritage

Listing. Member. 1996-98

Australian National Committee of the Blue Shield: Inaugural Convenor and

Australia ICOMOS pillar member

Association for Preservation Technology (US)

Cook's Cottage Management Committee - with the City of Melbourne

Historic Environment Editorial Committee, 1996-2002

ICOM (International Council on Museums)

ICORP - ICOMOS International Scientific Committee on Risk Preparedness.

Secretary-General 1999-2009, Treasurer 2010-

ICOMOS (international Council on Monuments and Sites) Scientific Council – Secretary-General 2006-2010.

La Trobe Society Inc. - Latrobeana Technical Editor

Museums Australia Inc.

National Cultural Heritage Forum - Inaugural Member, 1996 - 97

National Trust of Australia (Victoria)

Past Councillor (15 years), Past Chairman of many committees

Australian Institute of Architects. Heritage Committee – including term as Deputy Chair

Victorian Planning and Environmental Law Association

Royal Society of Victoria Inc.

Society Art Deco Inc.

SAHANZ (Society of Architectural Historians of Australia and New Zealand)

Victorian Society (UK) - Life member

Villa Alba Museum Inc. – Committee of Management to 2008 Wallpaper History Society (UK)

#### **Publications**

'Three Sides of a Square: The Influence of the London Squares on the Development of Jolimont Square'. *La Trobeana*, 2003

'Risk Preparedness: Beware! Prepare!' Paper presented at ICOMOS 13<sup>th</sup> Triennial General Assembly, Madrid, Dec. 2002 and publ. In Conference Proceedings.

'Critique: Cultural Landscapes and the Burra Charter', in *Landscape Australia*, Vol. 23, No. 4, Nov.-Jan., 2001.

'Melbourne's Monuments: Conservation Issues and Approaches', in *Monuments and the Millenium: Proceedings of a Joint Conference Organised by English Heritage and the United Kingdom Institute for Conservation.*London, James & James, 2001.

'A Fine Tradition of Exhibitions', Fookes, Ronnie, Hobbs, Sue and Riddett, Robyn. *Antipodes: Antiques and Fine Art.* Vol. 2, No. 2, July, 1998.

'Carpe Diem and the Exhibition of Enterprise!' The Australian Antique & Fine Art Dealers Fair. [Catalogue for 1995.] James A Johnson, Melbourne, 1995.

'Melbourne's Royal Exhibition Building: an Historic Interior Restored'. *The Australian Antique Collector.* 50th ed. July-December, 1995.

#### Historic Environment

"Creating a Window on the Past: Interpreting Industrial History". Vol. 11, no. 4, 1995.

'Monuments and Meanings'. Editor: Vol. 12, no. 2, 1996.

#### Trust News

'Restoration is Affordable!' (June, 1995)

'Ardoch Village - A Successful Blend of Heritage Conservation and 'New Residential Development'. (June, 1995)

'Exterior Colour Schemes: The Victorian Home' (Apr. 1994)

'Colour Schemes for Painted Victorian Interiors' (June 1994)

Editor: Restoration News (Aug. 1994- )

'How we Lived ... Two Centuries of Domestic Interiors (Aug. 1993) 'Restoration Needed at Villa Alba'. (Aug. 1987).

'In Defence of Heritage: Capturing the Living History of Australia's Wartime Industry'. Benson, John et al., eds. *Screening the Past: The Sixth Australian History and Film Conference Papers.* Media Centre, La Trobe University, Bundoora, 1993.

'Investigation of Building Interiors'. Sagazio, C (ed). *The National Trust Research Manual: Investigating Buildings, Gardens and Cultural Landscapes*. Allen & Unwin, Melbourne, 1992.

Down, G and Riddett, R. *The Old Melbourne Gaol.*National Trust of Australia (Victoria), Melbourne, 1991.

#### Walking Melbourne

Chairman of Editorial Committee for the National Trust of Australia (Victoria), Melbourne, 1988-91.

#### Papers: Conferences, Seminars, etc.

Three Sides of a Square: The Influence of the London Squares on the Development of Jolimont Square. La Trobe Society, 20 Aug., 2003.

'Beware! Prepare! Stay Alert!' ICOMOS 13th General Assembly, Madrid, December, 2003.

'A Building Worthy of the City' - Sir George Verdon, William Wardell and Melbourne's Gothic Bank'. *Wardell Centenary Symposium*, organised by Deakin University and held at the State Library of Victoria, November, 1999.

Sessional Lecturer (Heritage Risk Preparedness), Cultural Heritage Program, Deakin University, 2000 – present.

'Conservation of Public Monuments in Melbourne, Australia'. *Public Monuments and the Millennium.* Joint Conference organised by the Stone and Metals Sections of UKIC and English Heritage, with the support of the Public Monuments and Sculpture Association and held at the Victoria and Albert Museum, London 20-22 May, 1998.

'Victorian by Nature - Victorian by Design'. Keynote address. *Architectural Decoration 1900*. Conference organised by the Institute of Advanced Architectural Studies, Department of Archaeology, Centre for Conservation, University of York and held at the University of York, 18 and 23 May, 1998.

'Looking Through the Leadlight: An Interior View'. *The Middle Class Dream: Interwar House & Suburb Seminar*. Symposium organised by the National Trust of Australia (NSW) and held at Parliament House, Sydney 26-27 March, 1998.

Looking Forward with Hindsight. Environment Institute of Australia. 10th Anniversary Conference. Melbourne 1997. Professional Institutes and the Environment Panel Member.

Guest Lecturer: University of Melbourne Summer School, Dept. of Architecture and Planning, 1997.

'Sir Walter Scott and the Renewal of Scottish Pride: a Melbourne Example'. *SAHANZ Conference*, Auckland, October, 1996.

'William Morris: the Lingering Interior'. *William Morris: Romantic to Revolutionary, 1834-1896':* Symposium organised by the University of Melbourne Fine Arts Department and held at the University of Melbourne Museum of Art, 14 September, 1996.

'Victorian, Edwardian and Inter-War Colour Schemes'. The Home Show and National Trust Traditional Home Show, 1994-96.