OUR NEIGHBOURHOODS AT A GLANCE

Overview of North Melbourne

North Melbourne is a well-established area with a mix of residential and commercial uses and a strong heritage character. It is bounded by Flemington Road to the northeast, Victoria Street to the south and the Arden and Macaulay renewal precincts to the west.

The largest portion of residents in North Melbourne range between 20-34 years of age. The area presents an eclectic range of housing options including Victorian era terrace homes, converted warehouses, modern apartments and public housing. Local shopping strips, such as Errol Street, Victoria Street and Queensberry Street are the heart of the community, popular for their range of cafes, restaurants and boutiques. Contemporary performance and interactive artforms are enjoyed at Artshouse, Meat Market, and Comics Lounge.

The renewal precincts of Arden and Macaulay to the west of North Melbourne are expected to undergo significant change over the coming decades.

Flemington Municipality map Bridge Station NORTH MELBOURNE PARKVILLE Alfred Street Curran Street Royal Brougham Street Children's Macaulay Station Erskine Stree Canning Street Pleasance The Royal Women's Hospital ord Melbourne The Royal NORTH Melbourne MELBOURNE Victorian Comprehensive Cancer Centre O'Shanassy Arden Street Street Queensberry 90 Street Arts House 0 200m North Melbourne Town Hall Nard Capel North Victoria Melbourne Station Queen Victoria

North Melbourne in the City of Melbourne

Features of North Melbourne

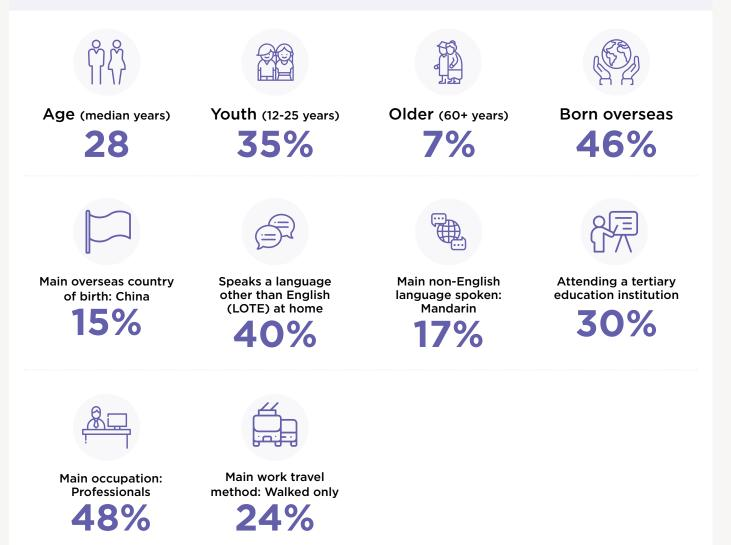
Population



Number of businesses **766**

Data was sourced from the 2016 Australian Bureau of Statistics (ABS) Census of Population and Housing. To learn more about this data, including definitions, visit: abs.gov.au/census/guide-census-data

Residents



Data was sourced from the 2016 Australian Bureau of Statistics (ABS) Census of Population and Housing. To learn more about this data, including definitions, visit: abs.gov.au/census/guide-census-data

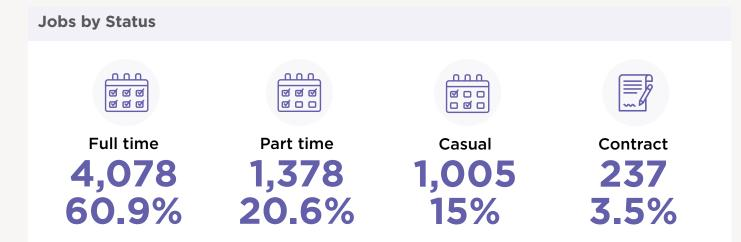


Data was sourced from the 2016 Australian Bureau of Statistics (ABS) Census of Population and Housing. To learn more about this data, including definitions, visit: abs.gov.au/census/guide-census-data

Top Three Employment Types

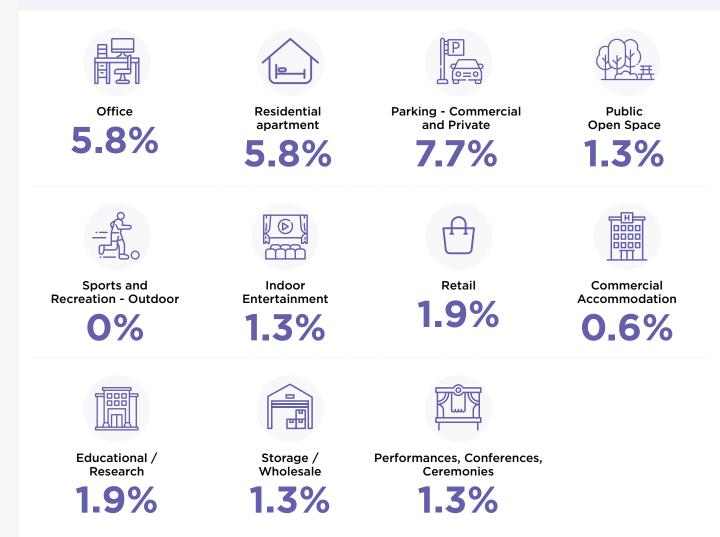


Data was sourced from the 2019 City of Melbourne Census of Land Use and Employment (CLUE). To learn more about this data, including definitions, visit: melbourne.vic.gov.au/about-melbourne/research-and-statistics/city-economy/census-land-use-employment/Pages/clue.aspx



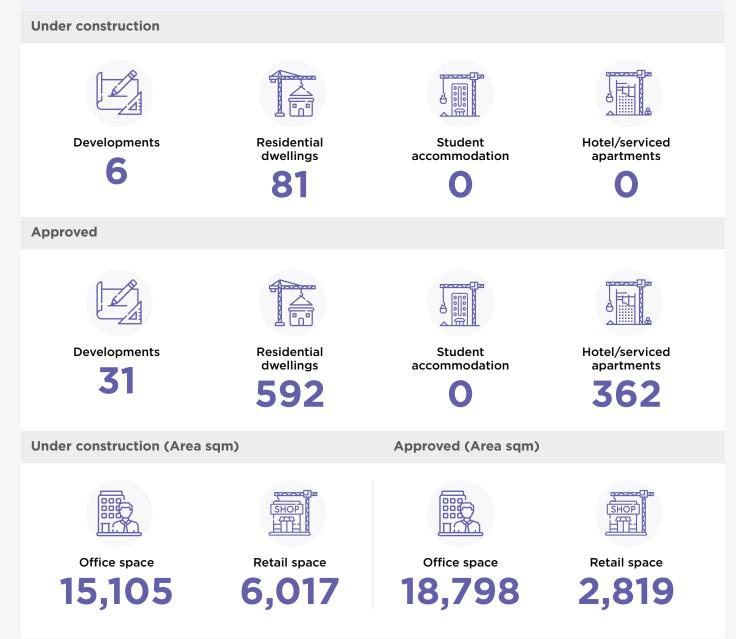
Data was sourced from the 2019 City of Melbourne Census of Land Use and Employment (CLUE). To learn more about this data, including definitions, visit: melbourne.vic.gov.au/about-melbourne/research-and-statistics/city-economy/census-land-use-employment/Pages/clue.aspx

Land Use (Percentage of total neighbourhood - list not exhaustive)



Data was sourced from the 2019 City of Melbourne Census of Land Use and Employment (CLUE). To learn more about this data, including definitions, visit: melbourne.vic.gov.au/about-melbourne/research-and-statistics/city-economy/census-vland-use-employment/Pages/clue.aspx

Development Activity (major new commercial and residential property development)



Data was sourced from the November 2020 City of Melbourne's Development Activity Monitor (DAM). To learn more about this data, including definitions, visit: developmentactivity.melbourne.vic.gov.au/

Services in North Melbourne

Community Facilities and Local Amenities (list not exhaustive)

Childcare services

Goodstart Early Learning North Melbourne Lady Huntingfield Children's Centre North Melbourne Children's Centre St Catherine's Early Education Centre North Melbourne Maternal and Child Health Centre North Melbourne Children's Centre

Libraries and Community Spaces

North Melbourne Library The Centre North Melbourne Language & Learning Australian Legion of Ex-Servicemen & Women

Recreation Parks and Open Spaces

Bedford Street Reserve Chapman Street Reserve Courtney Street Reserve Curzon Street Reserve Errol St Reserve Gardiner Reserve Leveson Street Reserve Moonee Ponds Creek Pleasance Garden

Museums and Cultural spaces

Parkville Gallery Arts House Meat Market Gallerysmith Langford 120 Australian Centre of Performing Arts Melbourne Electronic Sound Studio Lithuanian Club

Council investments in North Melbourne

Recently completed

Gardiner Reserve - park expansion

Coming soon

 Lady Huntingfield - A new integrated early learning and family services centre

Further information

Macaulay Structure Plan Refresh 2020: participate.melbourne.vic.gov.au/macaulay-refresh Lady Huntingfield Early Learning and Family Services Centre: melbourne.vic.gov.au/community/child-care/ Pages/lady-huntingfield-childrens-centre.aspx

West Gate Tunnel Project: westgatetunnelproject.vic.gov.au/construction/port-to-city

Arden-Macaulay Structure Plan: participate.melbourne.vic.gov.au/arden

Moonee Ponds Creek: participate.melbourne.vic.gov.au/moonee-ponds-creek

CITY OF MELBOURNE

Please note this profile contains information that was collected prior to the COVID-19 event and may not represent the current situation. The information does, however, provide a baseline which shows where the population was at the time it was collected. Refer to each category to see the source of the data and when the information presented was collected.

Primary Healthcare Facilities

The Royal Melbourne Hospital Errol Street Medical Centre North Melbourne Family Medical Centre Royal Park Medical Victoria Street Acupuncture and Medical Centre

Educational Institutions

St Mary's Anglican Kindergarten North Melbourne North Melbourne Primary School St Michael's Primary School St Aloysius College

Police Services

North Melbourne Police Station

Transport Links

Flemington Bridge Train Station Tram routes 57, 58, 59 Bus route 402

Data was sourced from the 2019 City of Melbourne Census of Land Use and Employment (CLUE). To learn more about this data, including definitions, visit: melbourne.vic.gov.au/about-melbourne/research-and-statistics/city-economy/ census-land-use-employment/Pages/clue.aspx