# OUR NEIGHBOURHOODS AT A GLANCE

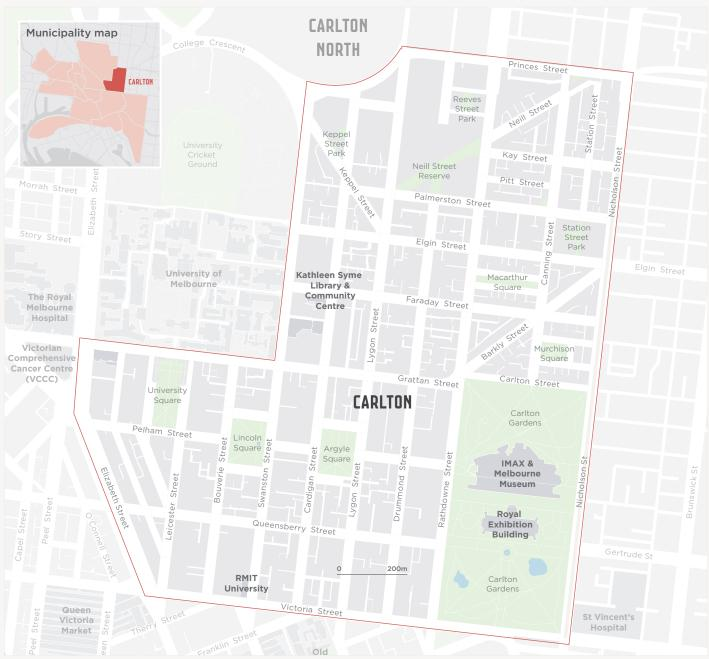
## **Overview of Carlton**

Carlton is a diverse suburb, well-known for the Italian cafes and restaurants of Lygon Street, its Victorian heritage streets and buildings, and its leafy parks and gardens.

Carlton is home to the second largest population of our municipality, with a significant proportion of residents born overseas, mostly in India, east and south-east Asia. Many of Carlton's residents are local and international students, who attend the nearby University of Melbourne and RMIT University. Carlton takes on a distinct character to the west of Swanston Street in the 'City North' precinct, where warehouses mix with larger university and office buildings.

As well as entertainment, cultural and leisure activities, Carlton has educational, business, retail and residential facilities. Carlton Gardens contain the contemporary Melbourne Museum and the domed 19th century Royal Exhibition Building that has World Heritage status.

## Carlton in the City of Melbourne



## **Features of Carlton**

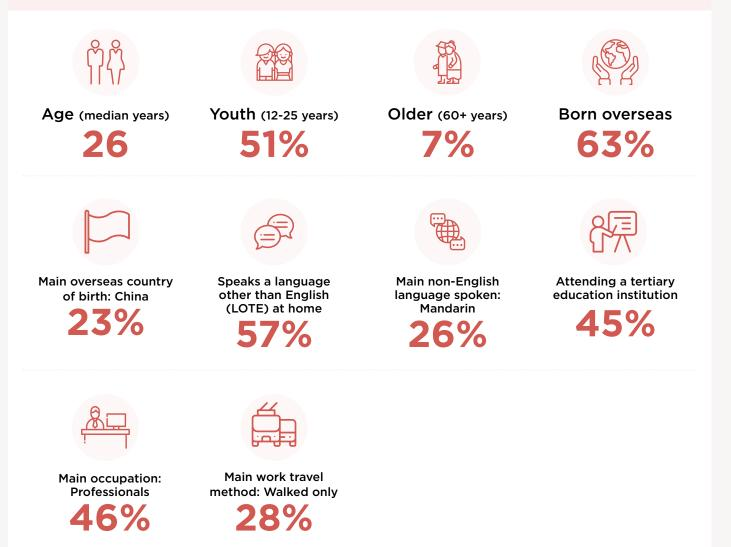
#### Population



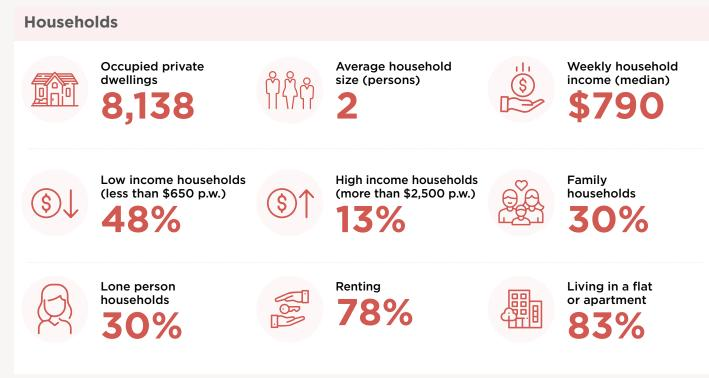
Number of businesses **1,107** 

Data was sourced from the 2016 Australian Bureau of Statistics (ABS) Census of Population and Housing. To learn more about this data, including definitions, visit: abs.gov.au/census/guide-census-data

#### Residents



Data was sourced from the 2016 Australian Bureau of Statistics (ABS) Census of Population and Housing. To learn more about this data, including definitions, visit: abs.gov.au/census/guide-census-data



Data was sourced from the 2016 Australian Bureau of Statistics (ABS) Census of Population and Housing. To learn more about this data, including definitions, visit: abs.gov.au/census/guide-census-data

#### **Top Three Employment Types**

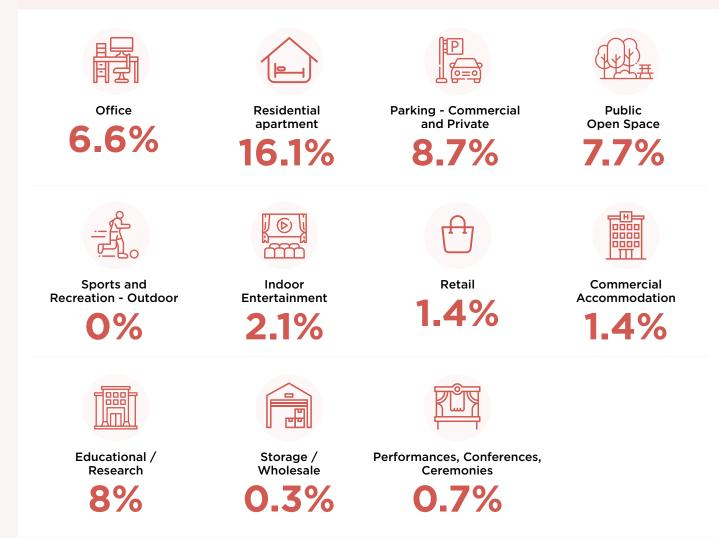


Data was sourced from the 2019 City of Melbourne Census of Land Use and Employment (CLUE). To learn more about this data, including definitions, visit: melbourne.vic.gov.au/about-melbourne/research-and-statistics/city-economy/census-land-use-employment/Pages/clue.aspx



Data was sourced from the 2019 City of Melbourne Census of Land Use and Employment (CLUE). To learn more about this data, including definitions, visit: melbourne.vic.gov.au/about-melbourne/research-and-statistics/city-economy/census-land-use-employment/Pages/clue.aspx


Land Use (Percentage of total neighbourhood - list not exhaustive)



Data was sourced from the 2019 City of Melbourne Census of Land Use and Employment (CLUE). To learn more about this data, including definitions, visit: melbourne.vic.gov.au/about-melbourne/research-and-statistics/city-economy/census-vland-use-employment/Pages/clue.aspx

Development Activity (major new commercial and residential property development)

**Under construction** 



Data was sourced from the November 2020 City of Melbourne's Development Activity Monitor (DAM). To learn more about this data, including definitions, visit: developmentactivity.melbourne.vic.gov.au/

## **Services in Carlton**

#### Community Facilities and Local Amenities (list not exhaustive)

#### **Childcare services**

Family Services @ Carlton Baths Central Carlton Children's Centre Central Family Day Care Co As It Tomaso Fiaschi Child Care Centre Lemon Tree Children's Centre Melbourne University Family Club Co-Operative Queensberry Children's Centre RMIT City Campus Children Centre University Of Melbourne Child Care

#### Libraries and Community Spaces

Kathleen Syme Library and Community Centre Multicultural Hub The Drum Youth Services

#### **Recreation Parks and Open Spaces**

Argyle Square Canning & Palmerston Streets Reserve Canling Street Reserve Carlton Gardens North Carlton Gardens South Keppel Street Park Lincoln Square MacArthur Square Murchison Square Station Street Open Space Palmerston Reserve Reese Street Park Palmerston Street Reserve University Square

#### **Museums and Cultural spaces**

Melbourne Museum Royal Exhibition Building La Mama

#### **Primary Healthcare Facilities**

AV & FL Gallichio Medical Practice Carlton Family Medical Dr CK Cheung Lygon Court Medical Clinic My Health Medical Centre Carlton

#### **Educational Institutions**

Melbourne Business School Melbourne Dental Clinic and School Royal Melbourne Institute Of Technology The University of Melbourne Carlton Gardens Primary School Trinity College

#### **Sporting and Physical Recreation Venues**

Carlton Baths

#### **Transport links**

Tram routes along Lygon, Swanston and Nicholson St Multiple bus routes

Data was sourced from the 2019 City of Melbourne Census of Land Use and Employment (CLUE). To learn more about this data, including definitions, visit: melbourne.vic.gov.au/about-melbourne/research-and-statistics/city-economy/ census-land-use-employment/Pages/clue.aspx

### **Council investments in Carlton**

#### **Recently completed**

 Carlton Central Learning Precinct - a new early learning and family services centre

#### **Coming soon**

- Lincoln Square redevelopment park expansion and a new play space
- University Square master plan early concept work for northern end, associated with Metro Tunnel project
- Cycle infrastructure new bike lanes

#### **Further information**

Lincoln Square Concept Plan: melbourne.vic.gov.au/building-and-development/urban-planning/local-area-planning/Pages/lincoln-square.aspx

City North Structure Plan: melbourne.vic.gov.au/building-and-development/urban-planning/local-area-planning/Pages/city-north-structure-plan.aspx

University Square Master Plan: participate.melbourne.vic.gov.au/universitysquare

CITY OF MELBOURNE

Please note this profile contains information that was collected prior to the COVID-19 event and may not represent the current situation. The information does, however, provide a baseline which shows where the population was at the time it was collected. Refer to each category to see the source of the data and when the information presented was collected.